# Linking the downtown tunnel to the Eastside

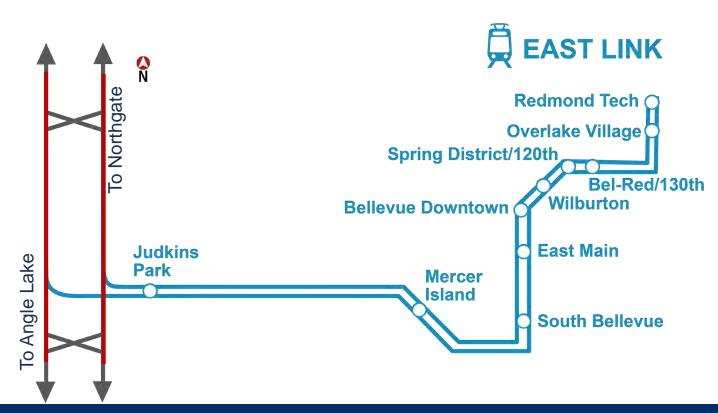
Citizen Oversight Panel
June 6, 2019



## East Link

#### **Overview**

10 stations14 milesOpens 2023





## Why we are here

- To share draft construction timelines, our operating plan, and our Connect 2020 communications plan during construction to connect East Link tracks to the downtown tunnel
- To describe service disruptions that will occur
- Seeking feedback and opportunities to collaborate





#### Connect 2020 overview

#### The solution

- Operate service on one track (known as "single-track operations") while construction takes place on the opposite track
- Operate single-track service from Stadium to Westlake for 10 weeks in early 2020
- Build temporary center platform for riders to transfer at Pioneer Square
- During 3 weekend closures, provide shuttle bus service from Sodo to Westlake

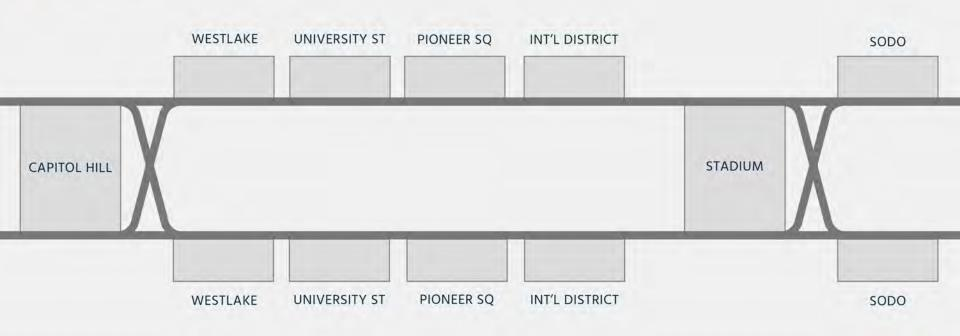




## Downtown tunnel track diagram

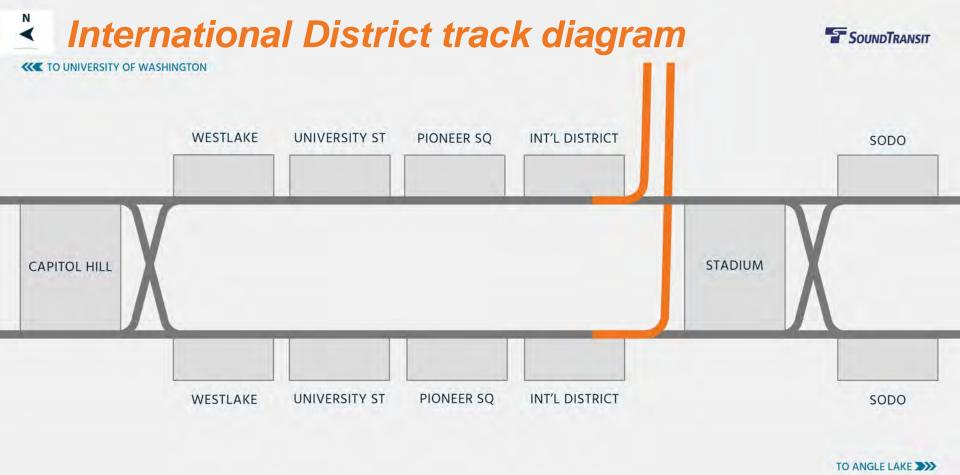


**TO UNIVERSITY OF WASHINGTON** 









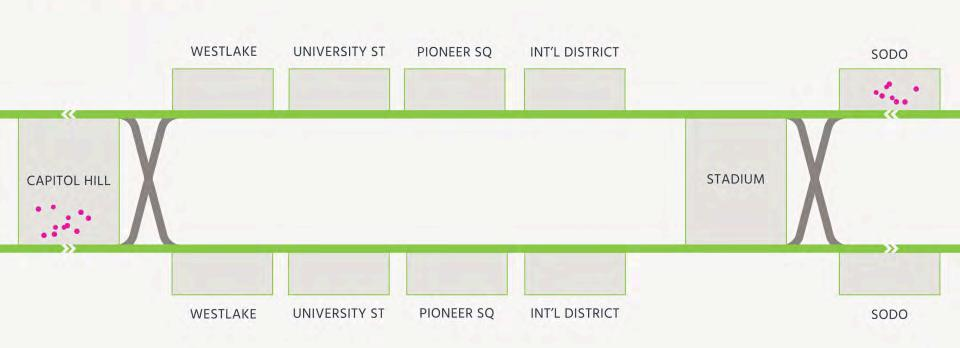




#### **Current track flow**




**TO UNIVERSITY OF WASHINGTON** 



#### N N

## Northbound closure, January-February



**CONTRACTOR OF WASHINGTON** 

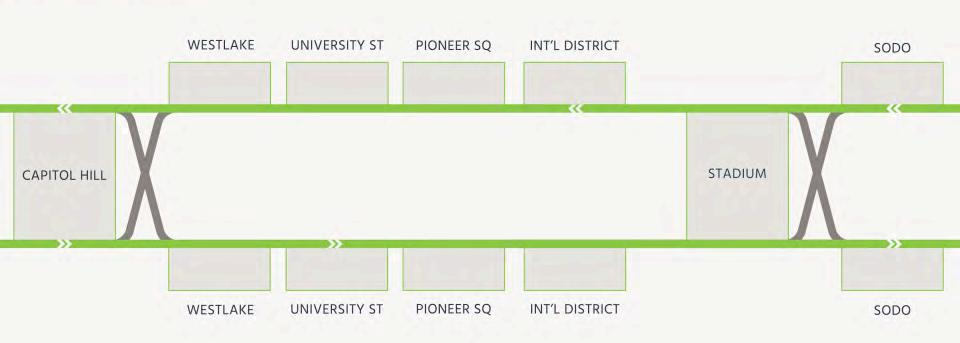


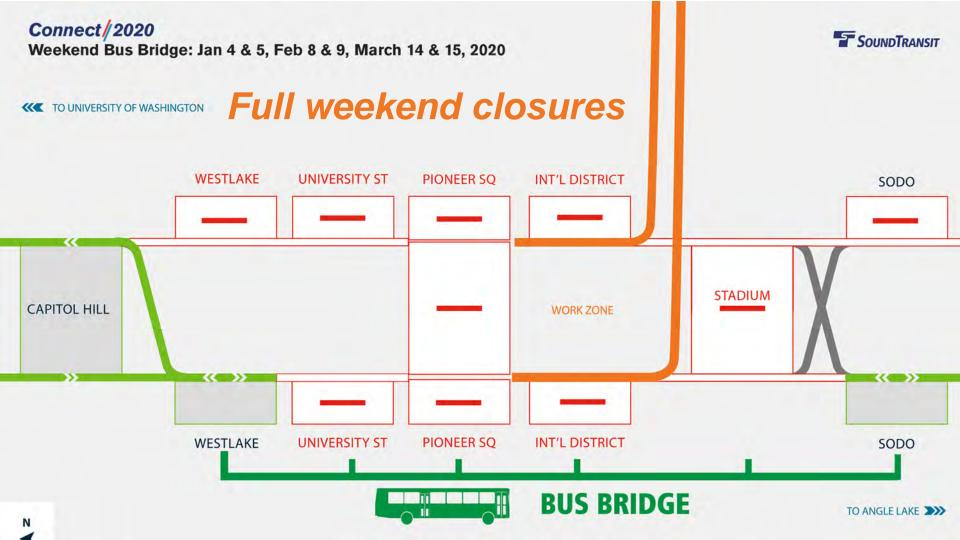


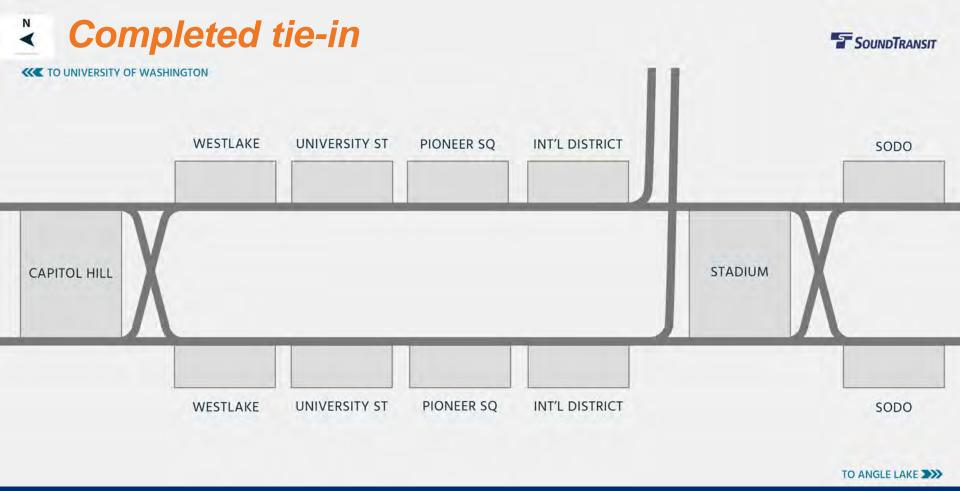
#### Southbound closure, February-March



**CONTRACTOR OF WASHINGTON** 











## Connect 2020: Why early 2020?





#### **Timeline**

1.	Rail-only downtown tunnel	March 2019
2.	Pre-closure work (signal upgrades, center platform, etc)	Aug-Dec 2019
3.	ST assumes tunnel ownership	January 2020
4.	Begin single-track service (Stadium to Westlake)	January 2020
5.	Switch single-track service from SB to NB track	February 2020
6.	Single-track service ends, regular service resumes	March 2020

#### Operating plan

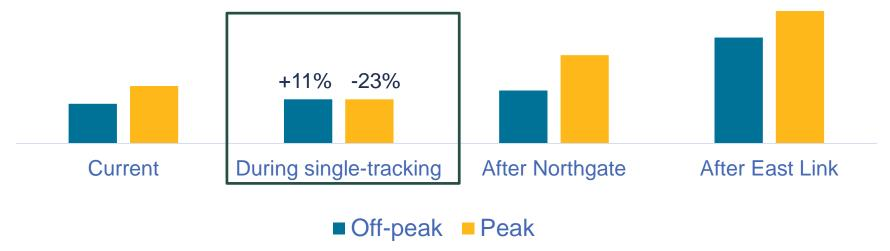
- Service pattern: two lines
  - University of Washington to Pioneer Square
  - Angle Lake to Pioneer Square
- **Frequency:** 12 minutes
- Train length: all 4-car trains
- Through riders:
  - Trains will meet at Pioneer Square for riders to transfer between lines
  - Temporary center platform will ease transfers
- Safety analysis: A bicycle and excess luggage safety plan is currently being developed



#### Customer capacity

- Peak: 23 percent less capacity than today
- Off-peak: 11 percent more capacity than today

#### Relative capacity during closure





#### Communication plan: timeline and goals

PRE-CLOSURE
Feb-Sept 2019

AWARENESS
Oct-Dec 2019

SINGLE-TRACKING
Jan-March 2020

**APPRECIATION**April 2020

Keep people moving

Riders and communities know why this is happening and how to stay informed

Riders know their options and plan ahead Riders know what to do and where to go

Riders feel appreciated and return to riding Link

#### **Communication themes**

PRE-CLOSURE
Feb-Sept 2019

AWARENESS
Oct-Dec 2019

SINGLE-TRACKING
Jan-March 2020

**APPRECIATION**April 2020

We're getting ready for Link expansion!

- We're investing in the system
- Plan ahead + travel options

- Expect crowding/delay
- •

- We're building
- How to stay informed

- Know before you go
- No surprises

- How to transfer
- Plan ahead
- Pardon our dust

- Thank you
- See you 2021



#### Key audiences

- Daily Link riders
- Visitors (i.e., passengers boarding at SeaTac)
- Sounder commuters who transfer at IDS
- Riders with mobility needs

- Bicycle commuters
- Riders with limited English proficiency
- Occasional riders
- Regional stakeholders
- Neighborhood residents and businesses



#### Communication tactics

#### PRE-CLOSURE Feb-Sept 2019

- Web page
- Blog posts
- Stakeholder briefings
- Community outreach
- Multilingual construction notices
- Rider alerts
- Agency coordination plans

#### **AWARENESS**

Oct-Dec 2019

- Digital ride guide, translated and ADA accessible
- How to's:
  - Maps
  - Video
  - Infographics
  - Paid media (advertising)

## SINGLE-TRACKING Jan-March 2020

- In-person staff ambassadors
- Temporary signage
- Rider alerts:
  - Print
  - Digital



## Thank you.



soundtransit.org



