



Tonight's agenda

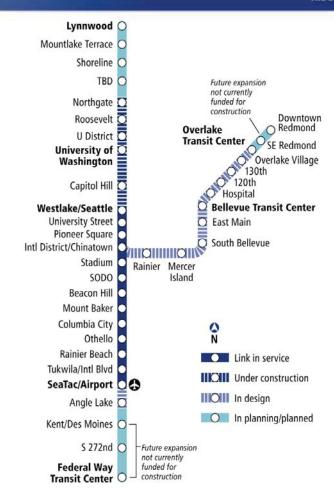
- 5-7 p.m. Open house
 - Meet the team
 - View design plans
 - Tell us what you think!
- 5:30 Presentation
 - Welcome and introductions (Katie Kuciemba)
 - East Link overview (Sue Comis)
 - Station design update (Mark Reddington)
 - STart (Barbara Luecke)
 - Questions and answers
- 6:00 Return to open house
- 7:00 Close





Link light rail system

- 16 miles of light rail with 13 stations currently in service
- University Link under construction; opens 2016
- ST2 Plan funded extensions to Overlake, South King County, and Lynnwood
- 50+ mile system
- New Operations and Maintenance Satellite Facility





East Link Overview

Length: 14 miles

Ride times:

Mercer Island to UW: 20 min.

• S. Bellevue to Airport: 50 min.

 Overlake Transit Center to Bellevue Transit Center: 10 min.

Rider projection: 50,000 daily by

2030

Budget: \$2.8 billion (2010 \$)

Start of Service: Targeted 2023





East Link timeline





What you can expect during final design

Design milestones

100 percent design

Final design Open House (Spring 2013)

60 percent design (Second half of 2013)

90 percent design (2014) Start construction (targeted 2015)



Cost savings process and next steps

- Sound Transit Board and Bellevue City Council approved \$30-53 million in cost savings; finalized East Link alignment
- Up to \$5 million of the cost savings will be used to enhance pedestrian access and weather protection at the downtown Bellevue station





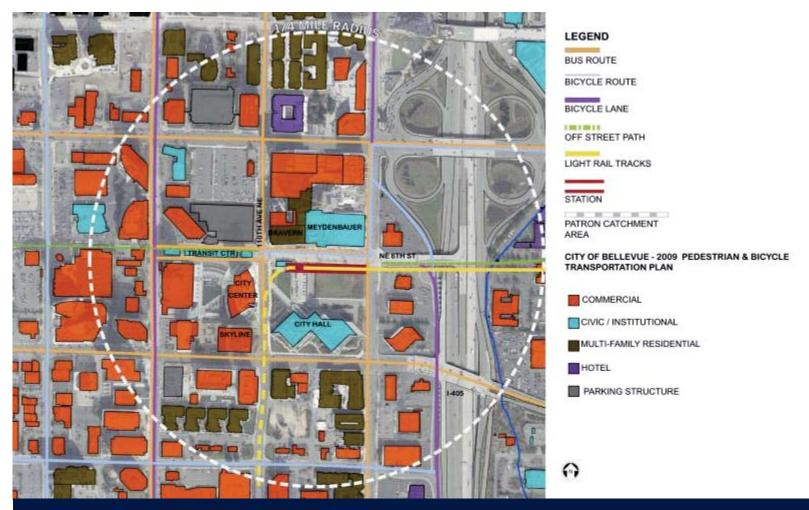





Downtown Bellevue Segment overview

- Serves downtown Bellevue and medical district and Wilburton area
- Tunnel and elevated alignment
- Two stations in this segment:
 - Bellevue Transit Center: NE 6th St. between 110th Ave & 112th Ave
 - Hospital Station: just north of NE 8th St in the former BNSF corridor
- Approximately 8,500 daily boardings (2030)





Bellevue Transit Center Station: Neighborhood context plan



Bellevue Transit Center Station: Site location



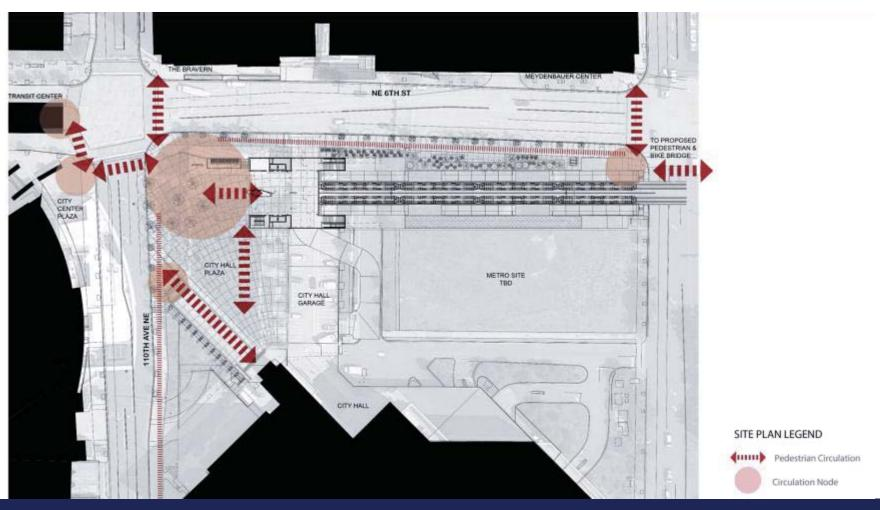




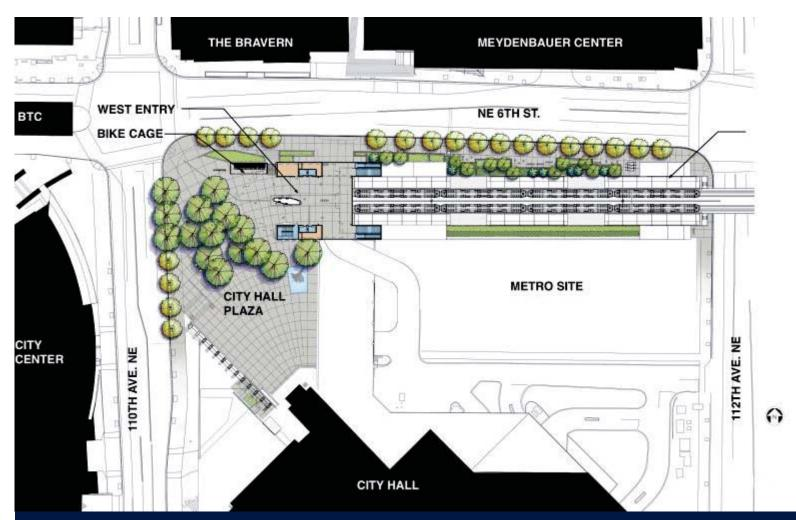
Looking Southeast

Looking Southwest

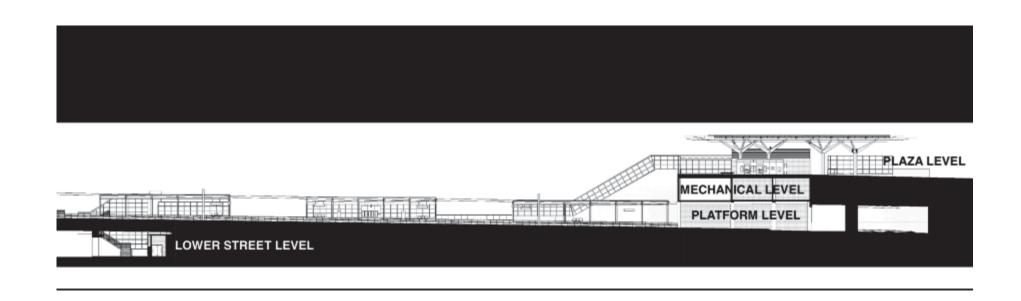
Bellevue Transit Center Station: Existing site photos




Bellevue Transit Center Station: Station area connections plan



Bellevue Transit Center Station: Site plan



Bellevue Transit Center Station: Longitudinal cross section looking south



Bellevue Transit Center Station: East entrance at 112th Ave NE & NE 6th St.



Bellevue Transit Center Station: Platform view looking west



Bellevue Transit Center Station: West entrance near 110th Ave NE & NE 6th St.



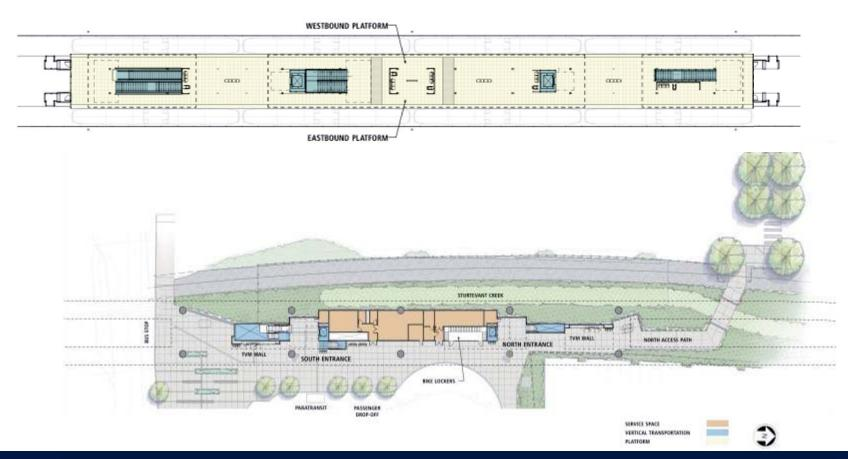
Bellevue Transit Center Station: Aerial view looking southeast



Hospital Station: neighborhood context plan



Hospital Station: Site plan & surface walkway



Hospital Station: Site plans (Platform & Ground Level)



Hospital Station: View of station looking northwest



Hospital Station: South entrance looking west



Hospital Station: platform view looking north



Permanent station names

- Reflect the nature of the community and environment
- Succinct and easy to read
- Comply with federal Americans with Disabilities Act guidelines and limited to 30 characters
- Avoid commercial references
- Avoid similar names or words in existing facilities





Sound Transit Art Program Start on LINK





Next steps

- Continue coordination with local jurisdictions
- Station naming outreach
- Select station artists
- Advance design to 60% milestone

Next East Link Meeting:

- South Bellevue Segment, May 30th
 - 5 7pm, Bellevue Hilton Hotel




We want to hear from you!

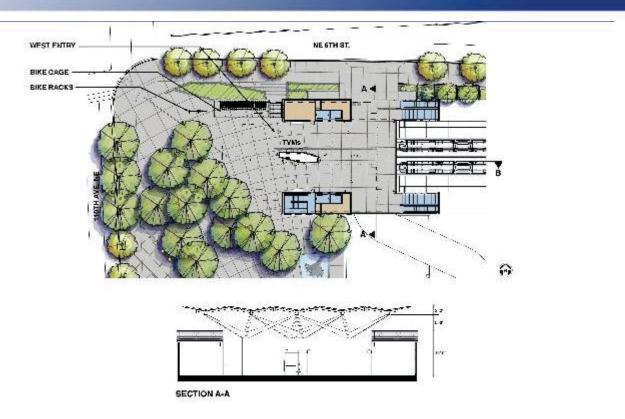
- Sound Transit Community Outreach staff is accessible by phone, email, and is available to meet in person
- Contact Community Outreach staff: <u>eastlink@soundtransit.org</u> or 206-398-5470
- Attend final design community meetings
- Sign-up to receive email updates: <u>www.soundtransit.org/subscribe</u>
- Visit the project website: www.soundtransit.org/eastlink



Questions?

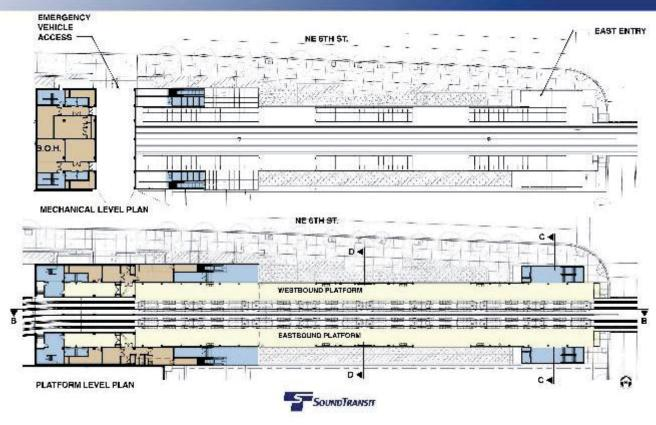






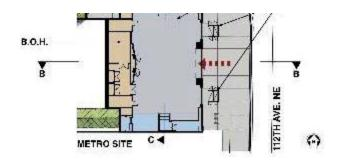
Bellevue Transit Center Station: West entry plan

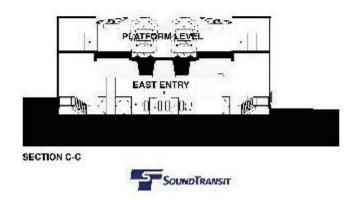




Bellevue Transit Center Station: Mezzanine and platform level plans






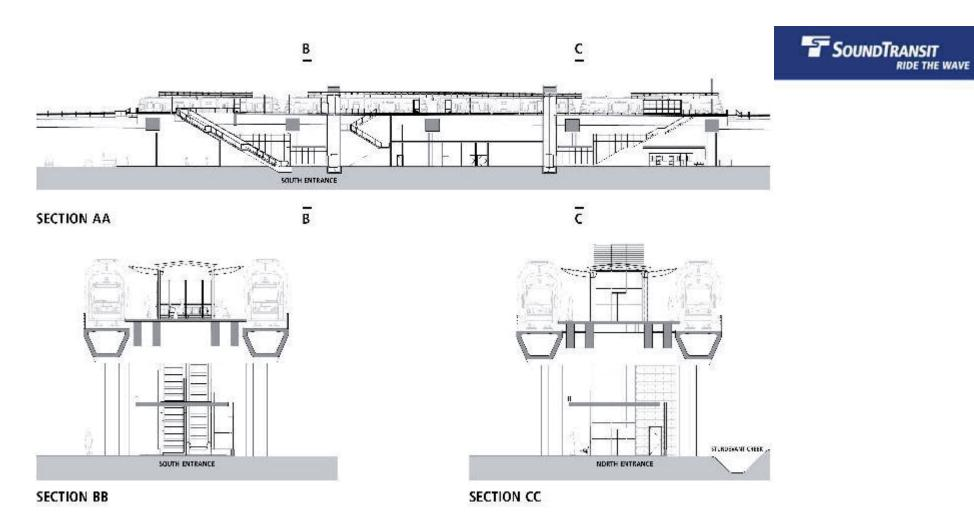


Bellevue Transit Center Station: Lower street level plan





Bellevue Transit Center Station: Cross sections looking west



Hospital Station cross sections