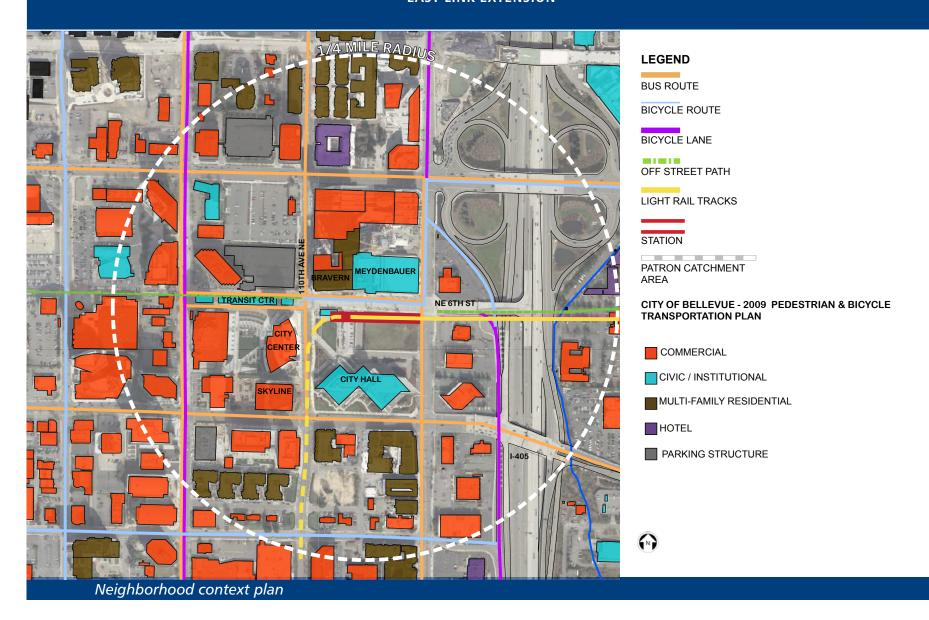

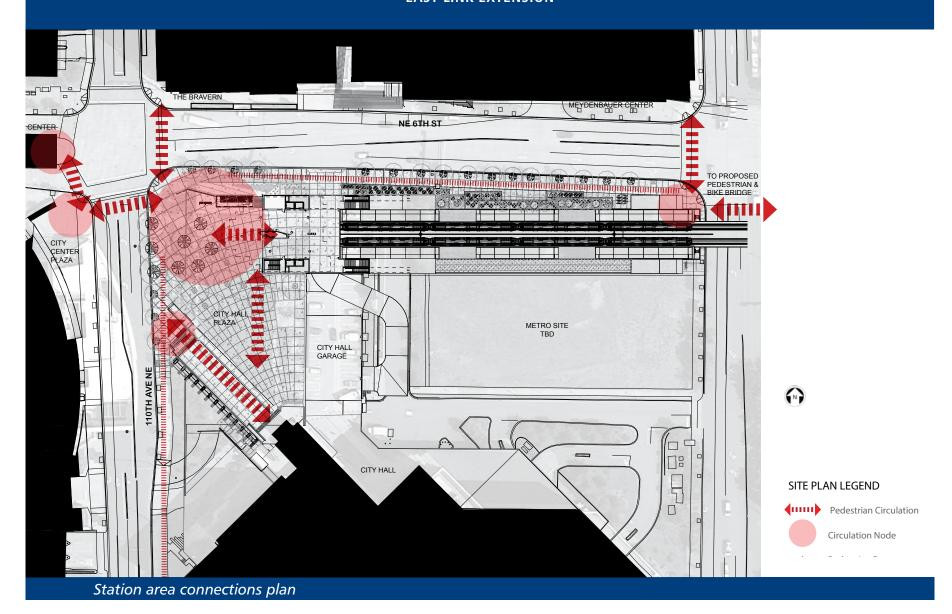
EAST LINK EXTENSION



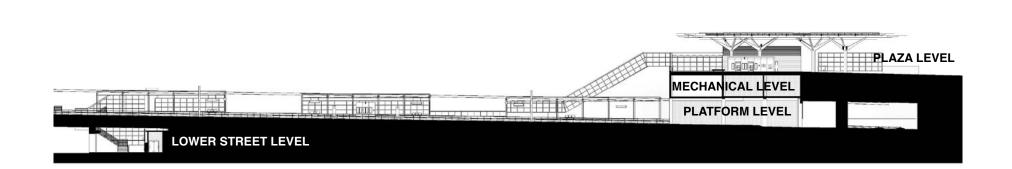




EAST LINK EXTENSION



Longitudinal section looking south

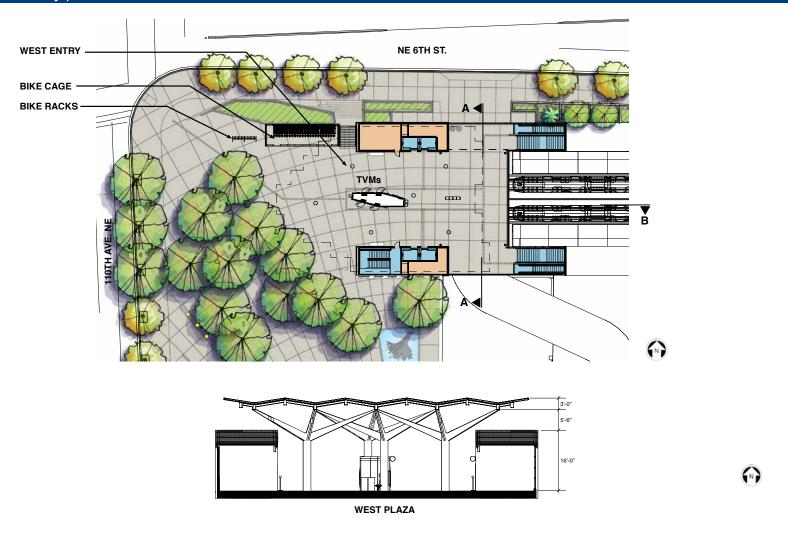




EAST LINK EXTENSION



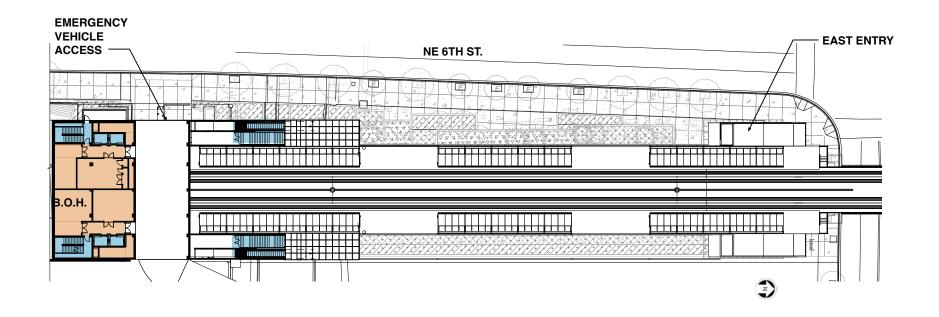
West entry plan





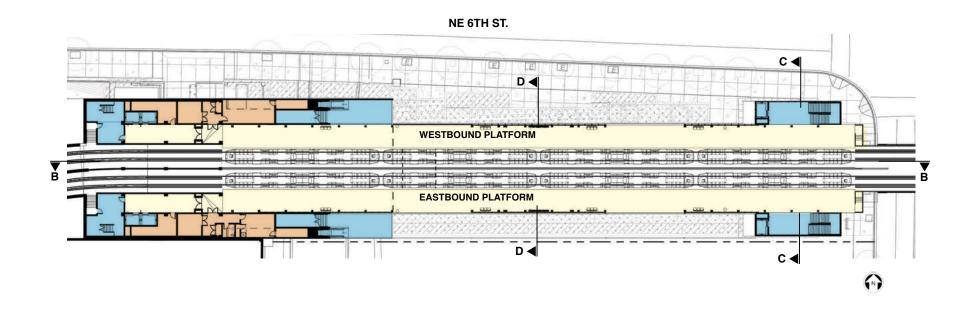
MAY 2013

EAST LINK EXTENSION



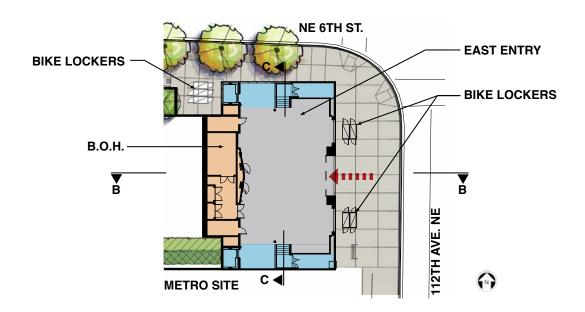
Mezzanine level plan

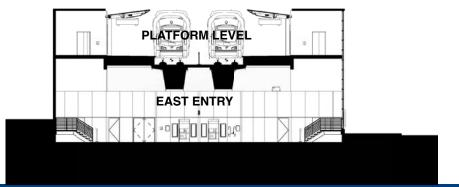
Platform level plan





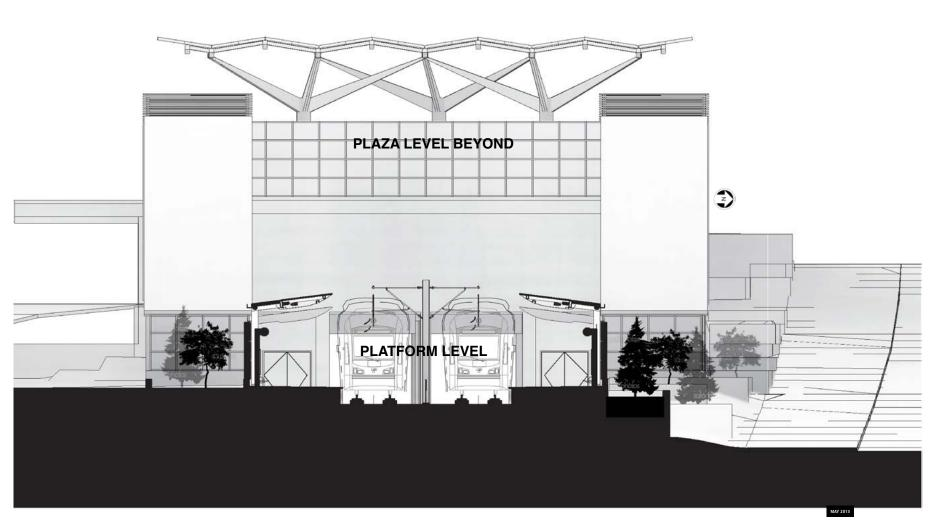
EAST LINK EXTENSION






East entry plan and cross section

Cross section looking west





EAST LINK EXTENSION





EAST LINK EXTENSION



