

Figure G-93. Viewpoint 29
I-5 Southbound at NE 187th Street
View to the south
Existing View



Figure G-94. Viewpoint 29
I-5 Southbound at NE 187th Street
View to the south
Simulation: Preferred Alternative



Figure G-95. Viewpoint 29
I-5 Southbound at NE 187th Street
View to the south
Simulation: Alternative A1




Figure G-96. Viewpoint 29
I-5 Southbound at NE 187th Street
View to the south
Simulation: Alternatives A3, A7, and A11



Figure G-97. Viewpoint 29
I-5 Southbound at NE 187th Street
View to the south
Simulation: Alternatives A5 and A10

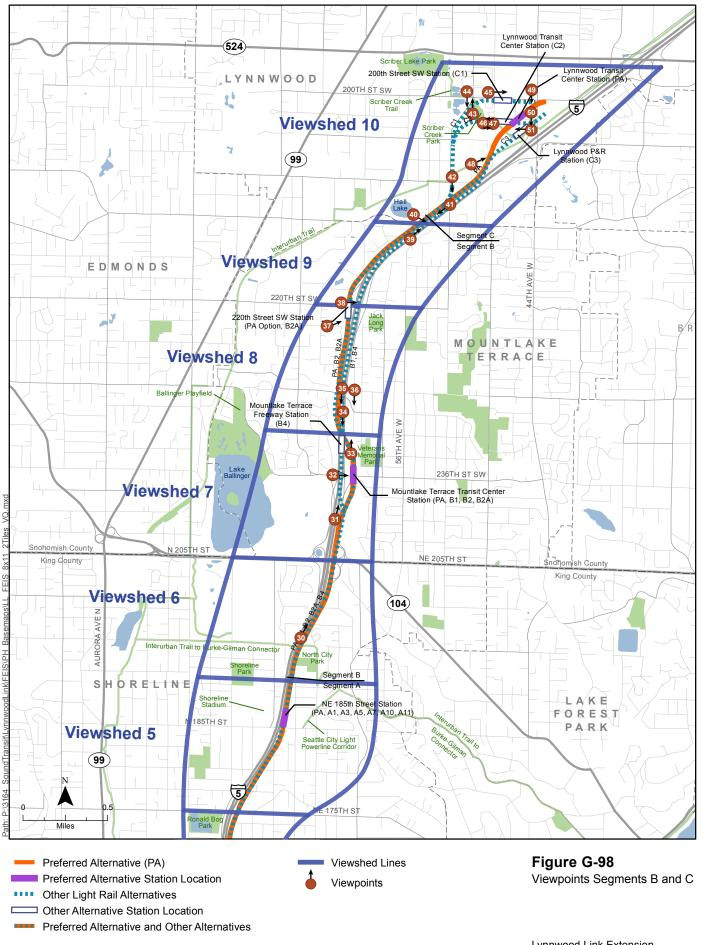




Figure G-99. Viewpoint 30
I-5 Northbound at NE 195th Street
View to the north
Existing View



Figure G-100. Viewpoint 30 I-5 Northbound at NE 195th Street View to the north Simulation: All Alternatives



Figure G-101. Viewpoint 31
I-5 Northbound at 240th Street SW
View to the north
Existing View



Figure G-102. Viewpoint 31
I-5 Northbound at 240th Street SW
View to the north
Simulation: Preferred Alternative and Alternatives B1 and B2A



Figure G-103. Viewpoint 31
I-5 Northbound at 240th Street SW
View to the north
Simulation: Alternative B4



Figure G-104. Viewpoint 32 236th Street SW View to the east Existing View



Figure G-105. Viewpoint 32
236th Street SW
View to the east
Simulation: Preferred Alternative and Alternatives B1 and B2A



Figure G-106. Viewpoint 32 236th Street SW View to the east Simulation: Alternative B4



Figure G-107. Viewpoint 33
I-5 Northbound at 232nd Street SW
View to the north
Existing View



Figure G-108. Viewpoint 33
I-5 Northbound at 232nd Street SW
View to the north
Simulation: Preferred Alternative and Alternative B2A



Figure G-109. Viewpoint 33
I-5 Northbound at 232nd Street SW
View to the north
Simulation: Alternative B1



Figure G-110. Viewpoint 33
I-5 Northbound at 232nd Street SW
View to the north
Simulation: Alternative B4



Figure G-111. Viewpoint 34
I-5 Southbound at 230th Street SW
View to the south
Existing View



Figure G-112. Viewpoint 34 I-5 Southbound at 230th Street SW

View to the south

Simulation: Preferred Alternative and Alternative B2A



Figure G-113. Viewpoint 34
I-5 Southbound at 230th Street SW
View to the south
Simulation: Alternative B1



Figure G-114. Viewpoint 34
I-5 Southbound at 230th Street SW
View to the south
Simulation: Alternative B4



Figure G-115. Viewpoint 35 I-5 Southbound at 230th Street SW View to the south Existing View



Figure G-116. Viewpoint 35 I-5 Southbound at 230th Street SW View to the south

Simulation: Preferred Alternative and Alternative B2A



Figure G-117. Viewpoint 36
I-5 Southbound at 230th Street SW Overpass
View to the south
Existing View



Figure G-118. Viewpoint 36
I-5 Southbound at 230th Street SW Overpass
View to the south
Simulation: Preferred Alternative and Alternative B2A



Figure G-119. Viewpoint 37
222nd Street SW east of 64th Avenue West
View to the east
Existing View



Figure G-120A. Viewpoint 37
222nd Street SW east of 64th Avenue West
View to the east
Simulation: Preferred Alternative and Alternative B2A



Figure G-120B. Viewpoint 37
222nd Street SW east of 64th Avenue West
View to the east
Simulation: Preferred Alternative with
220th Street SW Station Option



Figure G-121. Viewpoint 38 220th Street SW, west of I-5 View to the east Existing View



Figure G-122. Viewpoint 38 220th Street SW, west of I-5 View to the east Simulation: Preferred Alternative



Figure G-123. Viewpoint 38 220th Street SW, west of I-5 View to the east Simulation: Alternative B2A



Figure G-124. Viewpoint 39
I-5 Northbound at 212th Street SW
View to the north
Existing View



Figure G-125. Viewpoint 39
I-5 Northbound at 212th Street SW
View to the north
Simulation: Preferred Alternative and Alternative B2A
(Transitioning to Segment C alternatives with west side option)



Figure G-126. Viewpoint 39
I-5 Northbound at 212th Street SW
View to the north
Simulation: Alternatives B1 and B4
(Transitioning to Segment C alternatives with a median option)



Figure G-127. Viewpoint 40 Hall Lake View to the east Existing View



Figure G-128. Viewpoint 40
Hall Lake
View to the east
Simulation: Preferred Alternative and Alternative B2A



Figure G-129. Viewpoint 40
Hall Lake
View to the east
Simulation: Alternatives B1 and B4



Figure G-130. Viewpoint 41
I-5 Southbound at 50th Avenue West
View to the south
Existing View



Figure G-131. Viewpoint 41 I-5 Southbound at 50th Avenue West

View to the south
Simulation: Preferred Alternative and Alternative C3
with Alignment Option 2 on west side



Figure G-132. Viewpoint 41
I-5 Southbound at 50th Avenue West
View to the south
Simulation: Alternatives C1 and C2 with Alignment Option 1 in Median



Figure G-133. Viewpoint 41
I-5 Southbound at 50th Avenue West
View to the south

Simulation: Alternatives C1 and C2 with Alignment Option 2 on west side



Figure G-134. Viewpoint 42
52nd Avenue West at 208th Street SW
View to the south
Existing View



Figure G-135. Viewpoint 42
52nd Avenue West at 208th Street SW
View to the south

Simulation: Preferred Alternative and Alternative C3 with Alignment Option 2 from west side of I-5



Figure G-136. Viewpoint 42
52nd Avenue West at 208th Street SW
View to the south
Simulation: Alternatives C1 and C2 with Alignment Option 1 from I-5 Median



Figure G-137. Viewpoint 43
Scriber Creek Park
View to the north
Existing View



Figure G-138. Viewpoint 43
Scriber Creek Park
View to the north
Simulation: Alternative C1



Figure G-139. Viewpoint 44
50th Avenue West at 200th Street SW
View to the south
Existing View



Figure G-140. Viewpoint 44
50th Avenue West at 200th Street SW
View to the south
Simulation: Alternative C1




Figure G-141. Viewpoint 45 200th Street SW at 49th Avenue West View to the east Existing View



Figure G-142. Viewpoint 45 200th Street SW at 49th Avenue West View to the east Simulation: Alternative C1



Figure G-143. Viewpoint 46
Scriber Park Trail
View to the east
Existing View



Figure G-144. Viewpoint 46
Scriber Park Trail
View to the east
Simulation: Alternative C2



Figure G-145. Viewpoint 47
Lynnwood Transit Center
View to the west to Scriber Creek Trail
Existing View



Figure G-146. Viewpoint 47
Lynnwood Transit Center
View to the west to Scriber Creek Trail
Simulation: Alternative C2



Figure G-147. Viewpoint 48 Interurban Trail at 48th Avenue West View to the west Existing View



Figure G-148. Viewpoint 48
Interurban Trail at 48th Avenue West
View to the west
Simulation: Preferred Alternative and Alternative C3



Figure G-149. Viewpoint 49
44th Avenue West
View to the south
Existing View



Figure G-150. Viewpoint 49
44th Avenue West
View to the south
Simulation: Alternative C3



Figure G-151. Viewpoint 50
44th Avenue West from west of 200th Street SW
View to the south
Existing View



Figure G-152. Viewpoint 50 44th Avenue West from west of 200th Street SW

44th Avenue West from west of 200th Street SW
View to the south
Simulation: Preferred Alternative



Figure G-153. Viewpoint 51
Interurban Trail at 44th Avenue West
View to the west
Existing View



Figure G-154. Viewpoint 51
Interurban Trail at 44th Avenue West
View to the west
Simulation: Preferred Alternative



Figure G-155. Viewpoint 51
Interurban Trail at 44th Avenue West
View to the west
Simulation: Alternative C2



Figure G-156. Viewpoint 51
Interurban Trail at 44th Avenue West
View to the west
Simulation: Alternative C3