West Seattle and Ballard Links Extensions

System Expansion Committee

June 9, 2022



Why we're here today

- Receive overview of Draft EIS comments
- No action today



Presentation

- 1) Community engagement and collaboration
- 2) Overview of Draft EIS comments
- 3) Next Steps



Community engagement and collaboration



2016



PLANNING



2017-2019

Alternatives development

- Feb-March 2018: Early scoping
- Feb-April 2019: Scoping
- May-Oct 2019: Board identified preferred alternatives and other DEIS alternatives

2019-2023

Environmental review

Early 2022: Publish Draft EIS

Public comment period

Board confirms or modifies preferred alternatives

2023: Publish Final EIS

Board selects projects to be built

Federal Record of Decision



Alternatives development screening process

Broad range of initial alternatives

Refine remaining alternatives

Further evaluation

Preferred alternative(s) and other EIS alternatives



Ballard < 2037-2039* **Interbay** Lake 2037 **Seattle South Center Lake Union** Smith Cove Denny **Link** light rail Westlake West Seattle and Ballard Midtown **Link Extensions** Preferred alternatives Preferred alternatives with Int'l District/ Puget third-party funding Sound Chinatown Other Draft FIS alternatives Stadium Route profiles Flevated route Tunnel route Surface route SODO 🕹 Delridge Junction **Marian**

Draft EIS alternatives

What we're studying in this phase

- Preferred Alternatives
- Preferred Alternatives with Third-Party Funding
- Other Draft EIS alternatives

*Dates reflect an affordable schedule based on current financial projections and cost estimates, and a target schedule.





2016



PLANNING



2017-2019

Alternatives development

- Feb-March 2018: Early scoping
- Feb-April 2019: Scoping
- May-Oct 2019: Board identified preferred alternatives and other DEIS alternatives

2019-2023

Environmental review

Early 2022: Publish Draft EIS

Public comment period

Board confirms or modifies preferred alternatives

2023: Publish Final EIS

Board selects projects to be built

Federal Record of Decision




Draft EIS comment period



Published Draft EIS January 28, 2022



Comment period ended April 28, 2022





Building public awareness









Capacity building, expanding our reach

Community liaisons focused on *CID*, *Pioneer Square and the Delridge corridor*, provided strategic guidance and outreach support with:

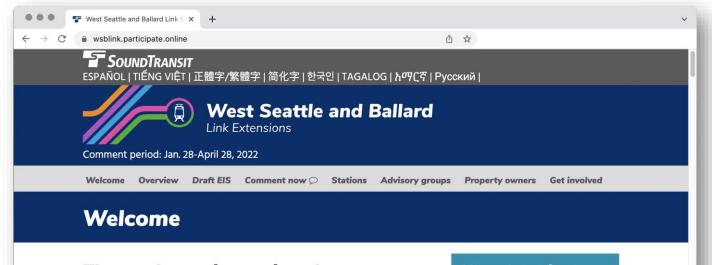
- Door-to-door business outreach
- Engaging at community events, fairs, festivals and other tabling opportunities
- Ethnic media and community presentations
- Enhancing in-language accessibility, commenting and feedback







Adaptive, Creative, Accessible



The results are in - review the environmental analysis now!

The <u>West Seattle and Ballard Link Extensions</u> (WSBLE) project is in the formal public comment period for the Draft Environmental Impact Statement (EIS). This is an especially important time to get involved and tell us what you think!

Share your thoughts by April 28, 2022

- Since May 2019, we have been studying <u>multiple light rail routes and</u> <u>station locations (called alternatives)</u> and conducting an environmental review of the project.
- This analysis is now available for review and public comment. We are
 accepting <u>comments</u> on the Draft EIS until April 28, 2022. This comment
 period is an important opportunity to help shape how light rail fits in
 your community.
- After reviewing the Draft EIS and the comments from agency partners and the public, the Sound Transit Board will confirm or modify the preferred alternative and station locations. Your input is an essential

About the project

The West Seattle and Ballard
Link Extensions will provide fast,
reliable light rail connections to
dense residential and job
centers throughout the region.
In addition, a new downtown
Seattle light rail tunnel will
provide capacity for the entire
regional system to operate
efficiently. These two separate
Link extensions are part of the
regional transit system
expansion approved by voters in
November 2016.

New to the project and looking for more background? Visit the







External engagement snapshot (1/28-4/28)



5,195 Draft EIS comments



5 Draft EIS public meetings



online engaging more than open house 19,500 online visitors



82 community briefings, office hours and workshops



74 property owner webinars, office hours and meetings



12 Community Advisory Group meetings



featured on 30 unique radio, digital and print publications



on social media platforms, with 140K+ impressions



Fairs, festivals and other tabling events



email updates engaging more than and blog posts 10,900 subscribers



1,200+ posters delivered along the corridor



Community liaisons

engaging more than **280** businesses

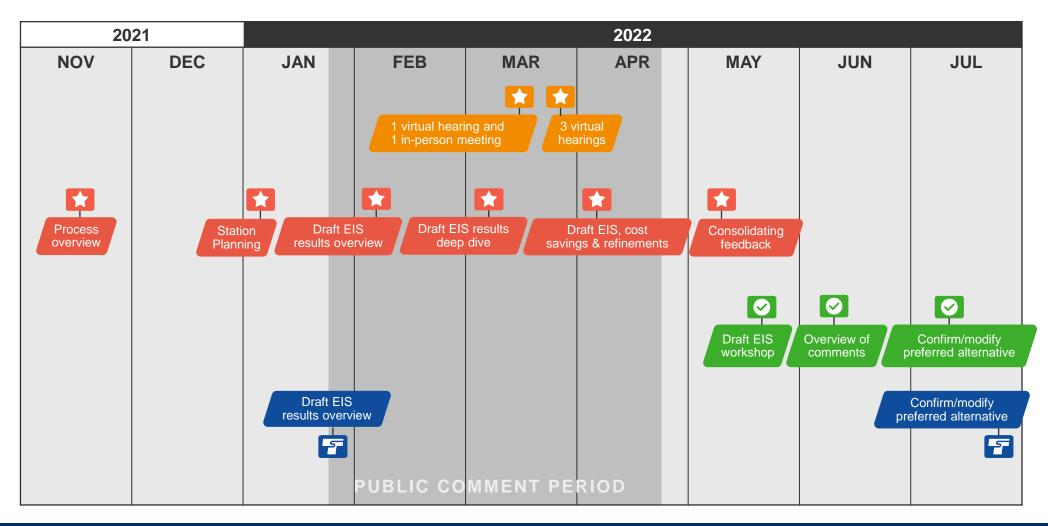
Community engagement and collaboration Draft Environmental Impact Statement (EIS)













Racial Equity Toolkit (RET) Report

Environmental review

✓ Released as a Draft

Sets forth RET Outcomes, for RET focus areas and corridor-wide

✓ Will be updated based on comments received on the Draft EIS



RET focus area outcomes

Chinatown / ID Station area

- Limit harmful impacts of the project and work with impacted communities to identify opportunities to repair past harm
- Maximize connections for all users, and
- Community shapes decisions that impact them, through self-determination and with a 100-year vision for future generations.

Delridge Corridor

- An excellent transfer experience including bus and rail integration and options for RET community-desired amenities provided at the station; and
- Equitable transit-oriented development serving the community.

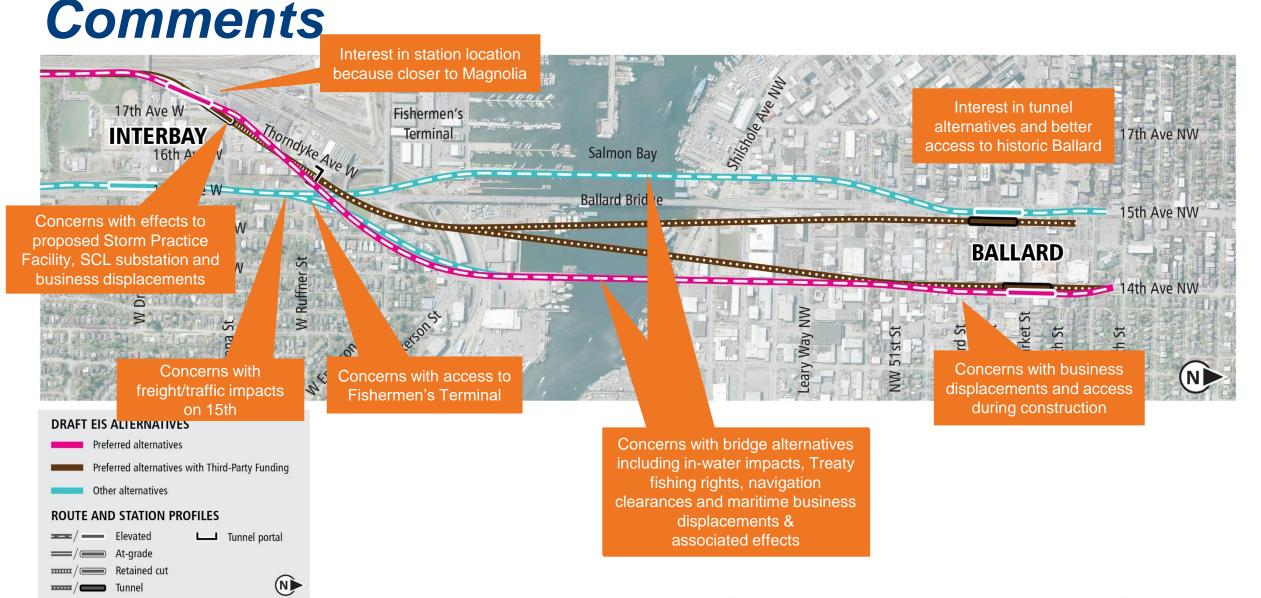




Overview of Draft EIS comments

Draft EIS alternatives

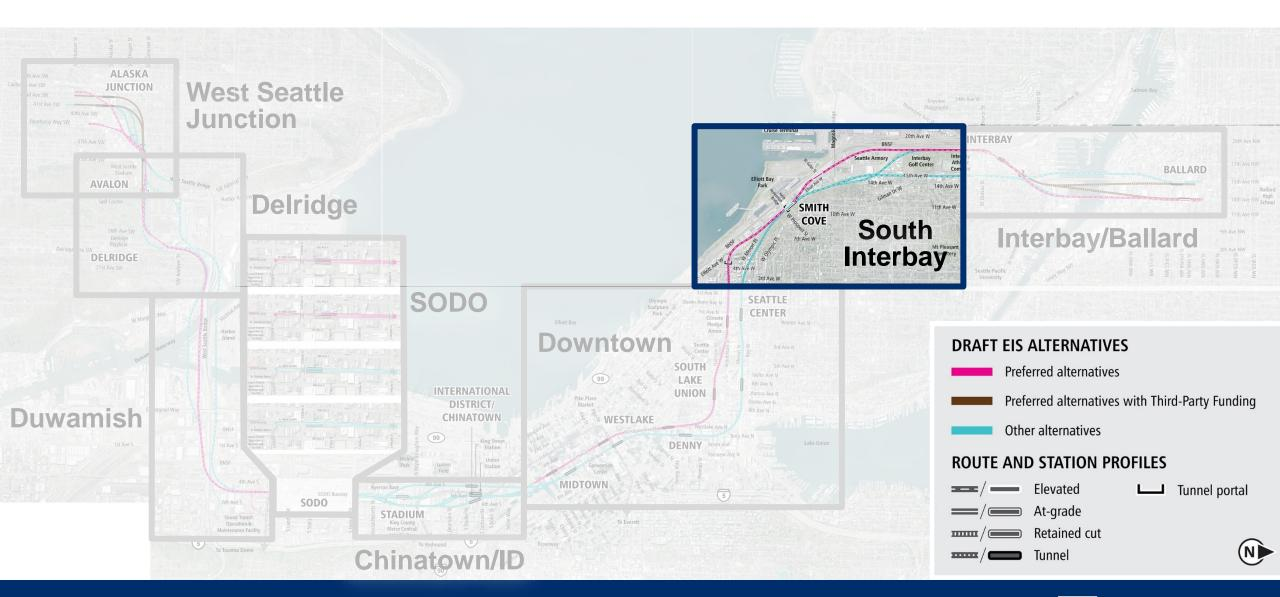


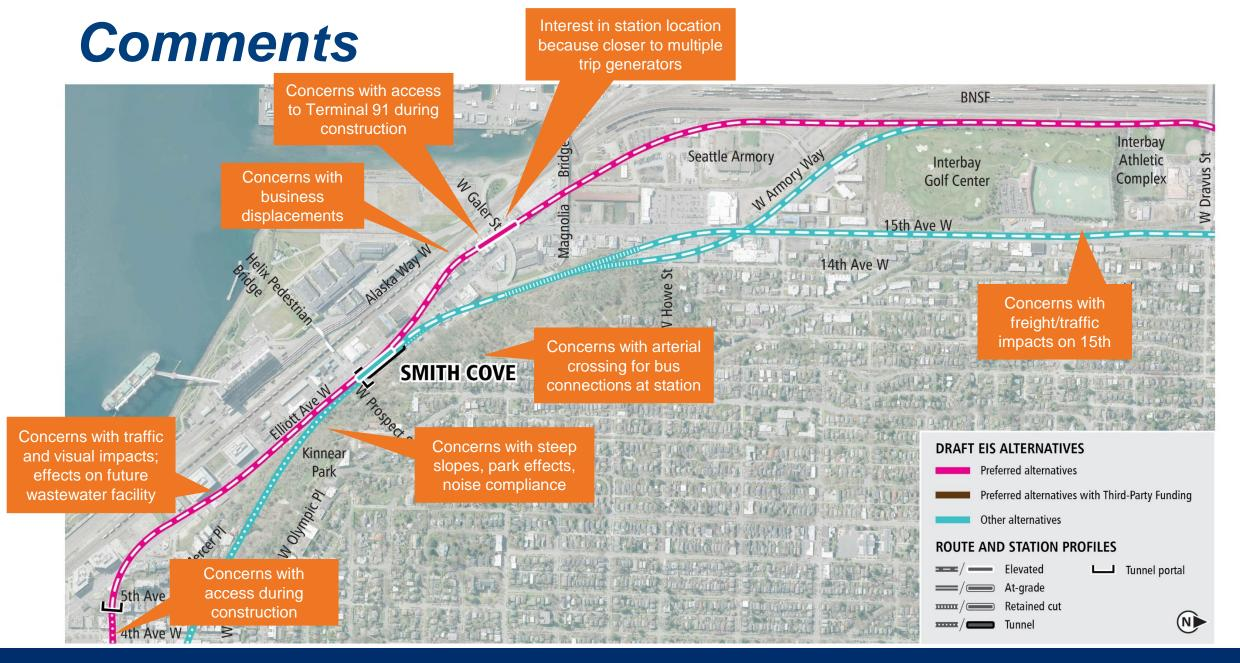


Diagrams are not to scale and all measurements are approximate for illustration purposes only.



Draft EIS alternatives

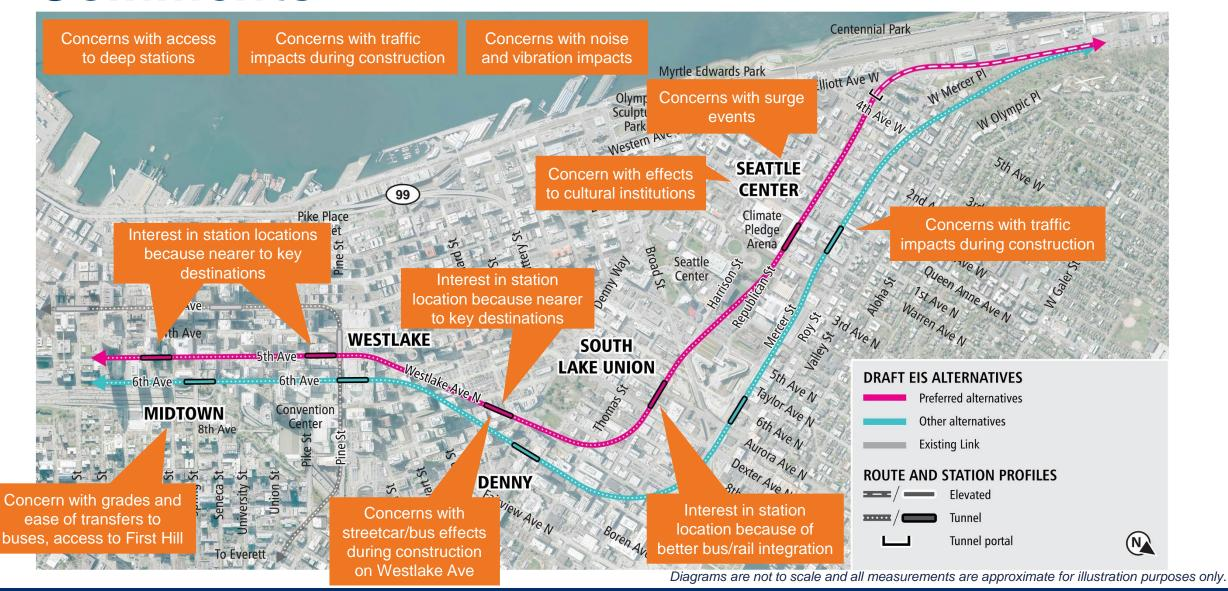




Draft EIS alternatives



Comments



Draft EIS alternatives





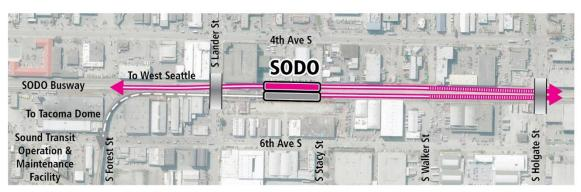
RET: Centering/Lifting up community input

- Recognize the multitude of past harms inflicted on the community from past infrastructure projects and policies that have ongoing effects today
- Strong concern over displacement of businesses in the CID, which are valued as places of gathering and community wealth-building, and potential loss of cultural identity and community ownership of land
- Desire to see additional near-term engagement between community and agency partners to collectively address remaining questions, minimize potential impacts and maximize community benefits, whether as part of design, through mitigation approaches, or as part of broader partnerships.
- Support for investment in public spaces that foster connections between CID and Pioneer Square, promote safety and a sense of belonging, and support for an improved experience for riders accessing transit services

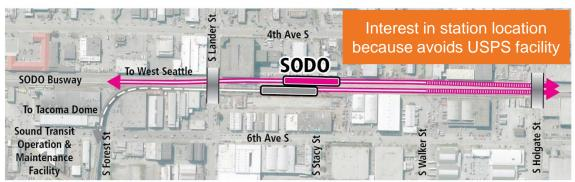
Draft EIS alternatives



Concerns with freight access and mobility during construction



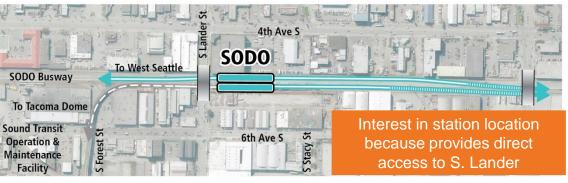
At-Grade Alternative (SODO-1a)



At-Grade Alternative (SODO-1a) Staggered Station Configuration

Concerns with effects to SODO Trail during construction


Concerns with property and business impacts



At-Grade South Station Option (SODO-1b)



Mixed Profile Alternative (SODO-2)

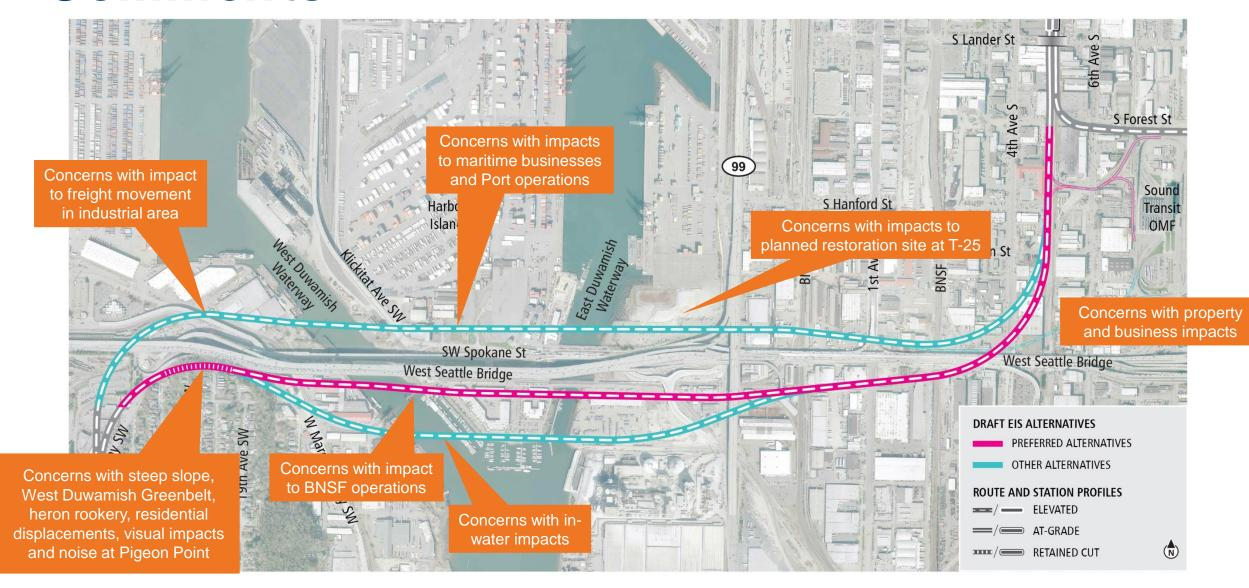




Draft EIS alternatives



Comments

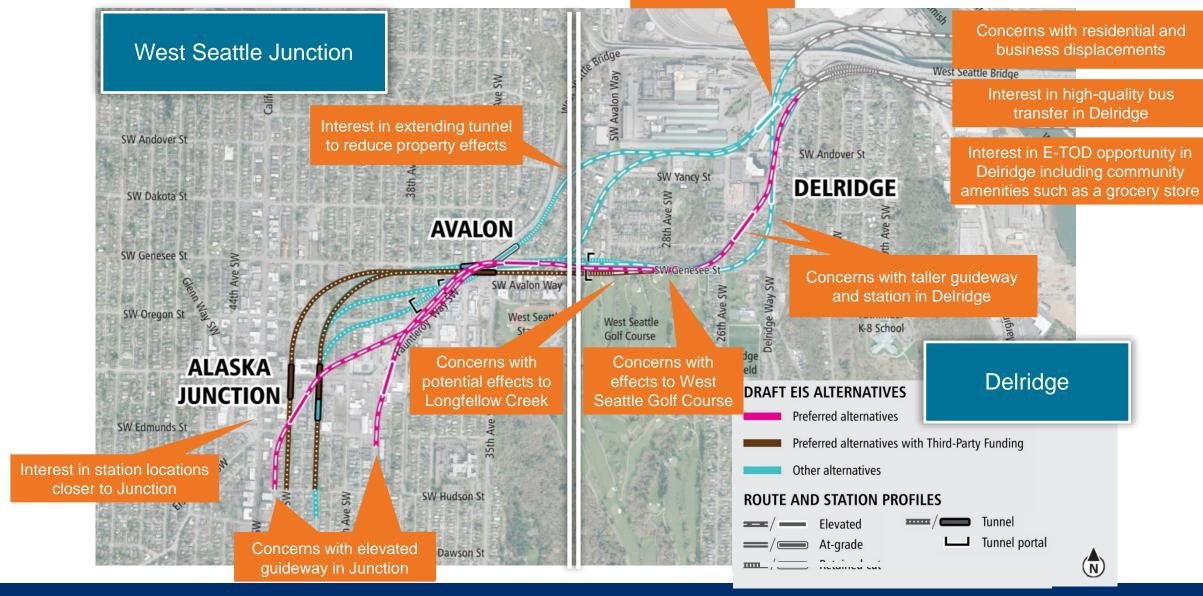


Draft EIS alternatives



Comments

Concerns with traffic and access around Nucor



RET: Centering/Lifting up community input

- Delridge Station should prioritize an integrated and well designed transfer experience from buses to light rail, better serving communities of color that will connect to the regional system from further south
- Interest in redevelopment occurring in the station area that includes affordable housing and neighborhood amenities, such as a grocery store
- Interest in preserving and where possible improving Longfellow Creek and the West Duwamish Greenbelt
- Concerns over potential displacements of organizations serving low-income and communities of color including, Alki Beach Academy, Transitional Resources, and Indian Child Welfare Office, a part of the Washington State Department of Children, Youth, and Families

Project-wide comments

Interests



Planning and encouraging more biking and walking mode share



Planning for future expansion and incorporating in design



Equitable TOD, particularly community-led/driven eTOD



Shallower tunnel stations



Fast and reliable transit transfers

Project-wide comments

Interests



Planning and encouraging more biking and walking mode share



Planning for future expansion and incorporating in design



Equitable TOD, particularly communityled/driven eTOD



Shallower tunnel stations



Fast and reliable transit transfers

Concerns



Station accessibility and reliability of vertical conveyances



Roadway closures and ADA access during construction



Traffic impacts related to elevated guideways



Pick-up/drop-off and neighborhood traffic impacts



Pedestrian safety for stations next to major arterials



Gentrification/ economic displacement related to light rail



Transit impacts during construction without good alternative routes



Project-wide comments

Interests



Planning and encouraging more biking and walking mode share



Planning for future expansion and incorporating in design



Equitable TOD, particularly community led/driven eTOD



Shallower tunnel stations



Fast and reliable transit transfers

Concerns



Station accessibility and reliability of vertica conveyances



Roadway closures and ADA-access during



Traffic impacts related to elevated guideways



Pick-up/drop-off and neighborhood traffic impacts



Pedestrian safety for stations next to major arterials



Gentrification/ economic displacement related to light rail



Transit impacts during construction without good alternative routes

Further Study Requests



More technical analysis of access, integration, TOD reflected in EIS write-up



More clarity on how stations will integrate into industrial lands planning



Integration of art and programming that supports sense of belonging for BIPOC



Reducing size, bulk, and complexity of stations to save costs and limit impacts



Early development of quality non-motorized detour routes during construction



Next Steps

Upcoming Sound Transit Board Meetings



Sound Transit Board

Overview of Draft EIS comments Thursday, June 23, 2022

System Expansion Committee

Confirm or Modify Preferred Alternative Thursday, July 14, 2022

Sound Transit Board

Confirm or Modify Preferred Alternative Thursday, July 28, 2022

Sound Transit Board and Committee meetings are livestreamed and recorded. For more information and meeting links, visit: https://www.soundtransit.org/get-to-know-us/board-directors/livestream-video



Next steps



Comments

Public comments shared with Sound Transit Board.

June 2022



Board action

Sound Transit Board confirms or modifies the preferred alternative.

July 2022



Final EIS

Sound Transit staff prepares the Final EIS, which responds to comments received on the Draft EIS.

Mid 2022 - 2023



Board action

Sound Transit Board selects the project to be built.

Late 2023



wsblink.participate.online





